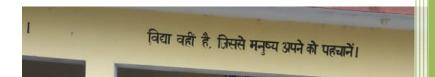
Govt. Degree College Khad



2021

Disaster management Plan



Contents

College Profile	3
Detail of the College	4
Meaning of Disaster Management	5
Objective of Disaster Management	5
Location Map of Distt. Una	6
Satellite view of Govt. Degree College Khad	7
Earthquake Hazard Map	7
Winds /thunderstorms Hazard Map	8
Plan for the Year 2021-22	8
Emergency Management Plan Checklist	9



College Profile

Situated in the beautiful lush green valley formed by the River Swan 7 overlooking the picturesque Shivalik Hills, Govt. Degree College Khad in Una is located on the Una-Gagrate highway about 20 kms. from Una. The popular demand of the masses, social activists, intellectual and philanthropists of the area culminated in a fruitful manner when the state cabinet acceded to the request and a notification was issued in May 2016, facilitating the opening of this college.

A piece of land measuring approximately 35 canals was identified, earmarked and transferred in the name of this College, the foundation stone of the building block was laid by the Chief Minister on 22nd November 2016. The new college building is expected to be ready in this session. The location of this college on a strategic place of a State highway is an added advantage for the students who can commute through various means of transport.

It is worth mentioning that this place is popularly known for producing great football players who have represented their teams at national & international level. The college would provide all such potential athletes a platform where they can enhance their skills to achieve their dreams without having to move to far off colleges. In addition to that, the poor, deprived and under privileged, who earlier were unable to go for higher education due to financial constraints,

are highly benefited. Besides, the College will also prove to be a boon for the girl students residing in the rural area, who could not pursue further studies after 10+2 as there was no college situated nearby. As such this college at Khad caters to the needs of so many students coming from over 100 villages situated in the vicinity of this place.

The College offers Bachelor of Arts (Pass) course and Bachelor of Commerce (Pass) course. The teaching would become commence with effect from 16th August 2021 in the campus of Pt. M.L.Dutta Memoral Govt. Senior Secondary School, Khad.

Detail of the College

- 1. Name of the college and code no provided by Department of Higher Education-Govt. Degree College Khad, Distt. Una (H.P.)
- 2. **AISHE Code C56639**
- 3. Postal address with PIN Code: VPO Khad, Sub-Teh. Ispur, Tehsil Haroli, Distt. Una (H.P.) 177207
- 4. Contact Number 9418296604
- 5. Number of Teacher Male 4 Female 2
- 6. Number of Students Male 53 Female 159
- 7. Number of Differently able Students: Male 1 Female Nil
- 8. Specify the type of Disability-- Specially enabled
- 9. Date of construction of college building still the process of under construction
- 10. Number of building in the college compound-1
- 11. Number of class room 6
- 12. Number of chemistry, Physics, Biology lab Nil
- 13. Number of library- Nil
- 14. Number of floors 02
- 15. Number of stair case 01
- 16. Do you have kitchen? **No,** Canteen **no**
- 17. Do you have toilets separate for Boys and Girls Yes
- 18. Number of Drinking Water points 1
- 19. Playground Size and open: 120X 80 mtrs.
- 20. Fire Extinguisher Installed no
- 21. number of sand Bucket installed No
- 22. Evacuation Drill Organized Yes

Organized Mock Drill, Campaign on Disaster Risk Reduction dated in 4th April 2018 & 4th April 2019. Total students participated -190

Meaning of Disaster Management

A disaster relates to catastrophe, plunged into helplessness, suffering from main cause of natural disaster affecting community. Disaster managements are essential process of planning, organizing, coordinating and implementing measures which are important or beneficial for:

- Prevention of any kind of disaster
- alleviation
- managements, to enhance capacity building
- quick action Response
- measuring the disaster
- Evacuation, rescue, rehabilitate
- Reestablishment

Objective of Disaster Management

First, the college falls in circle 5 seismic Zone. The area is also affected by winds/ thunderstorm. This affects the life and property of the institution, therefore the plan is necessary for pre, during and after the disaster and actions to be taken.

Secondly, for the fire break out internal-external, to deal with the situation accordingly.

Third, the road safety to avoid accidents on road side.

Fourth biological disasters due to COVID-19.

Location Map of Distt. Una

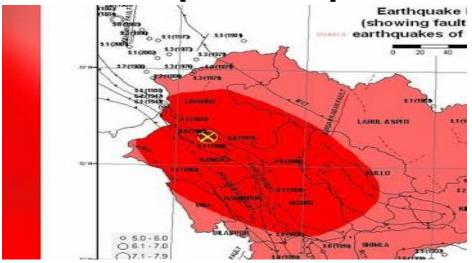


Location Map of GDC Khad

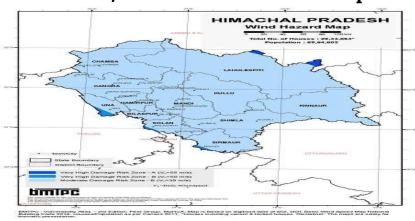




Earthquake Hazard Map



Winds /thunderstorms Hazard Map



Plan for the Year 2021-22

The disaster management plan for the session 2021-2022:

- 1. Drill (To be conducted in every month with the help of expert)
- 2. Installation of Fire Extinguishers
- 3. Awareness Programme to be conducted by Teacher.
- 4. Quick Response Team to be trained in due course of time. (To contact the Distt Disaster Management Authority and arrangement of training as per schedule provided by the agency)

Emergency Management Plan Checklist

Name of College & Location - Govt. Degree College Khad, Distt. Una (HP)-177207.

- 1. Have the emergency numbers been confirmed with the concerned departments?

 YES
- 2. Are the emergency contact numbers prominently displayed in the principal room?
- 3. Does the plan clearly specify procedures for reporting emergencies to the government services and the relevant education authority?

 YES
- 4. Are the potential risks within and up to a kilometer from the workplace identified?
- 5. Does the plan clearly mention about the evacuation plan? YES
- 6. Are the roles and responsibilities of key personnel's clearly defined –task force team leader, class teachers, office staff and students

 YES
- 7. Are the staff responsibilities to account for and supervise students during and following the emergency clearly described?

 YES